GEWEX Data and Assessment Panel Overview

Jörg Schulz, Chair Matthew McCabe, Vice Chair Credits to all GDAP members, data project and assessment leads and reviewers



BSRN Relation to GEWEX and GCOS

- The Baseline Surface Radiation Network (BSRN) has operated since 1992 under the auspices of GEWEX;
- It has established the relevant measurement techniques and has been recognised since 2004 as the GCOS Baseline Network for Surface Radiation;
- GCOS status report (2015) saw an improvement compared to 2009 in station availability;
- Data-scarce areas remain, however, especially over oceans and for eastern Africa and central Asia (hard to address);
- Need more BSRN tower sites in particular for albedo evaluation.



BSRN and GCOS

A14: Ensure continued long-term operation of the BSRN and expand the network

Action: Ensure continued long-term operation of the BSRN and expand the network to obtain globally more representative coverage. Establish formal analysis infrastructure.

Who: Parties' national services and research programmes operating BSRN sites in cooperation with AOPC and the WCRP GEWEX Radiation Panel.

Time-Frame: Ongoing (network operation and extension); by 2012 (analysis infrastructure).

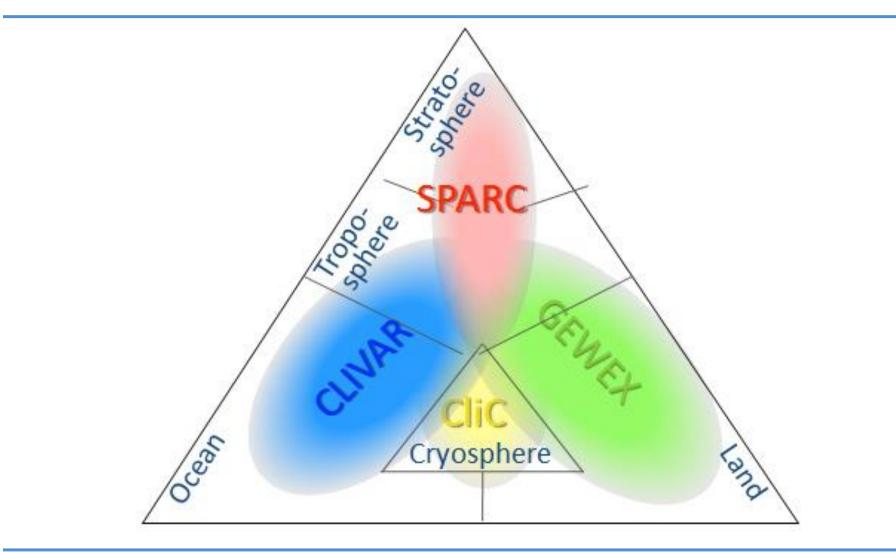
Performance Indicator: The number of BSRN stations regularly submitting data to International Data Centres; analysis infrastructure in place.

Annual Cost Implications: 1-10M US\$ (20% in non-Annex-I Parties).

- GCOS is revising its Implementation Plan during 2016 and Actions may change;
- Watch out for open review of the GCOS IP during July and August 2016 and raise your voice if needed.



GEWEX within WCRP






WCRP Grand Challenges

Joint Scient	ific Committee		Joint Planning Staf	F
Modeling Advisory Council		Data Advisory Council		
	roups on: Coupled Mo mate (WGRC), Seasona		•	NE),
CliC	CLIVAR	GEWEX	SPARC	CORDEX
Regional Sea-	Level Change and Coa	stal Impacts		
Melting Ice an	nd Global Consequence	es		
Changes in W	ater Availability	Land-	Troposphere	Regional
Climate Cloud Circulat	Atmosphore ion and Climate Sensi	Atmosphere	-Stratosphere	Climate
				Downscaling
Understanding	g and Predicting Weat	iner and Climate Ext	remes	
Clic	CLIVAR	Geu/ex	SPARC Stratosphere-troposphere	



Clouds and observations of Water, Heating & Circulation

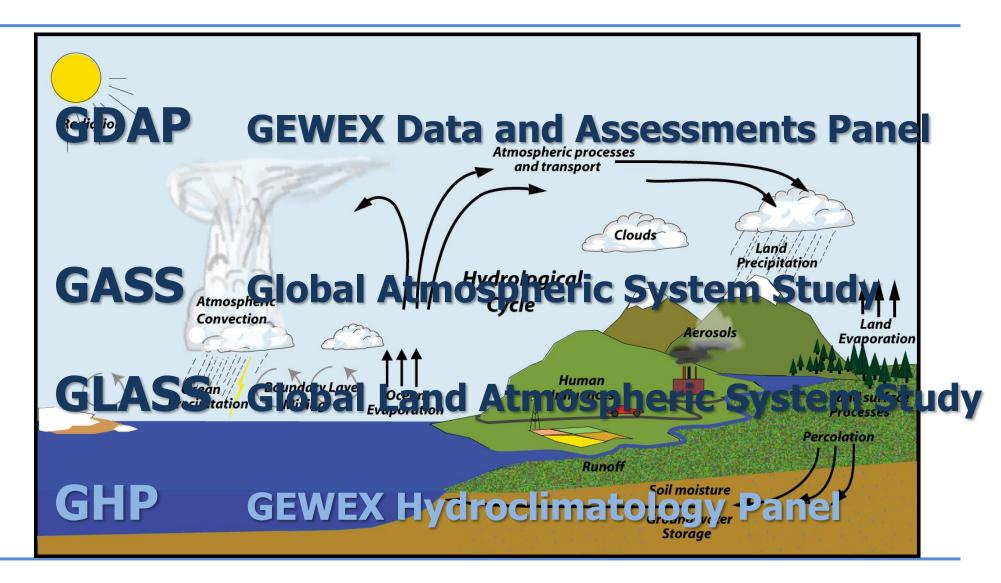


- 1. Atmospheric cloud radiative effects (CERES-like, for sfc radiation budget and vertical profiles of radiative cooling)
- 2. Highly-vertically resolved water vapor in LT (sharp gradients bw/ PBL and free troposphere)
- 3. Better estimates of cloud water path (separation of clouds and precipitation)
- 4. Vertical structure of latent heating, including surface evaporation (esp. below clouds for feedback studies)
- 5. Large-scale vertical velocity / convergence (esp. for mean circulation, tropics, MJO, prospects w/ ADM-Aeolus)
- 6. Support for a more continuous culture of complementary field experiments

(see details in S. Bony, GCOS conference 2016)



GEWEX Major Components

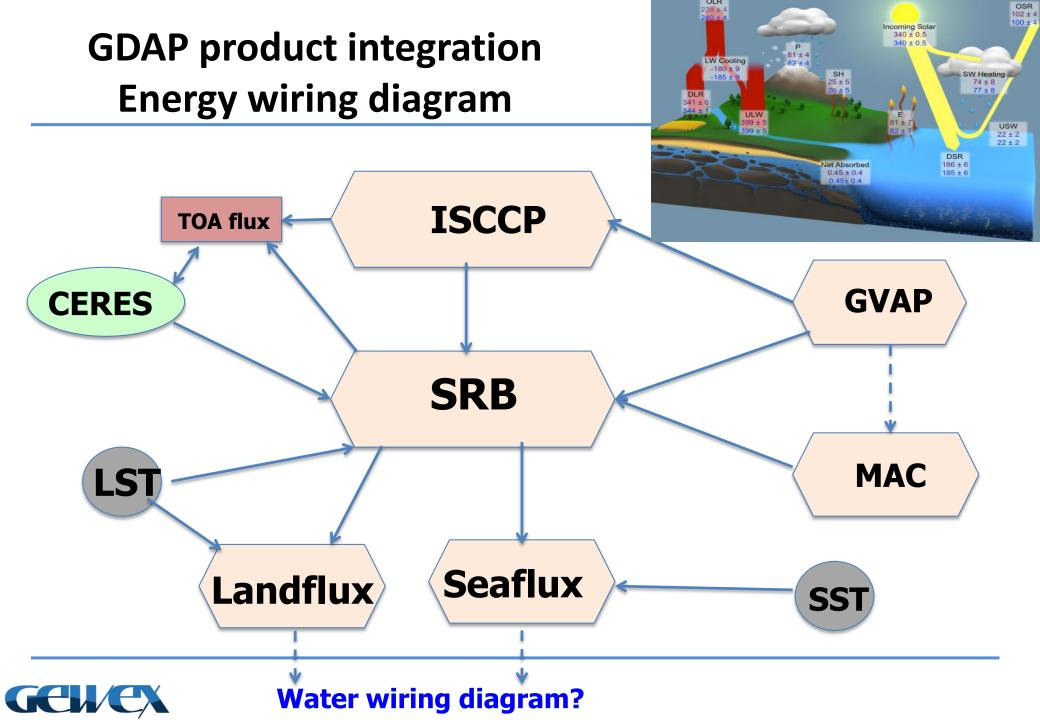




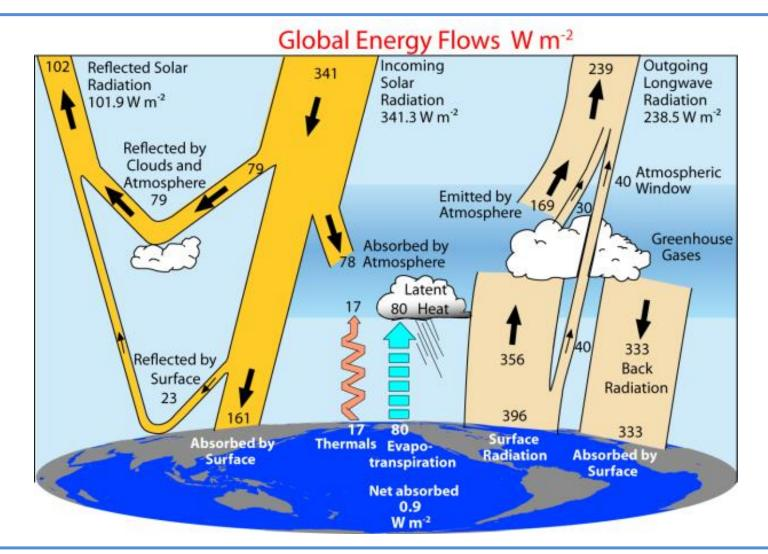
GDAP Objectives

- Data records (including those for climate monitoring)
 - Guide production and analysis of global data sets with respect to GEWEX questions, e.g., energy and water budget closure;
 - Use new data sources in the data sets, e.g. GPM
 - Tailor data sets to needs of GCs, e.g., water availability, extremes and PROES activities and directly participate/interact with GCs and PROESs;
 - Evaluation of climate models obs4mips connect;
- Ground-based networks
 - Guidance of surface networks such as BSRN and GPCC needed for assessments
 - Evaluation of satellite products
 - Evaluation and tuning of models
- Data quality assessments (water vapour, aerosol, precipitation, soil moisture)
 - To assure quality and knowledge about data sets including suitability for applications;
 - To improve uncertainty estimation for data records
 - Assess adequacy of observing system Interact with CEOS/CGMS WG Climate
- Science
 - Energy and water cycle closure
 - Process studies, e.g., Upper Tropospheric Clouds and Convection Process Evaluation Study
 - Uncertainty characterisation, e.g. following principles coming from metrology





Closing the Earth's Energy Balance





Trenberth et al., 2009

Closing the Earth's Energy Balance

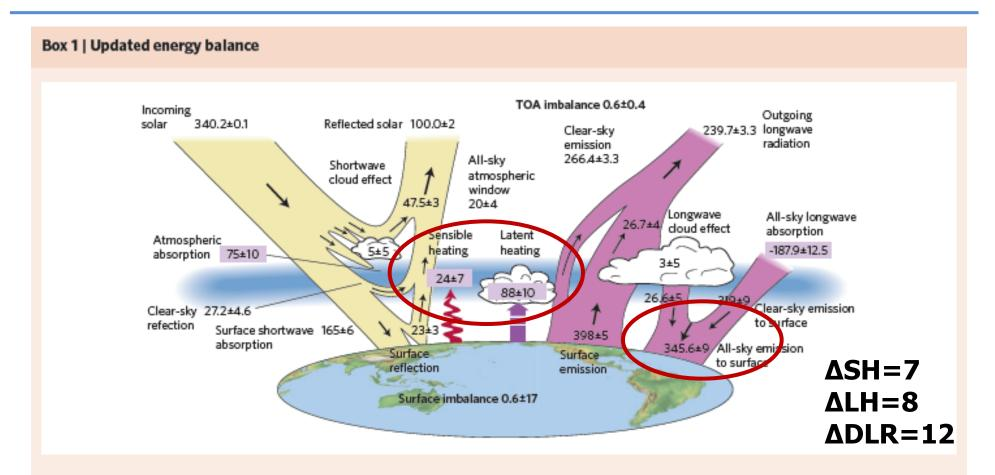
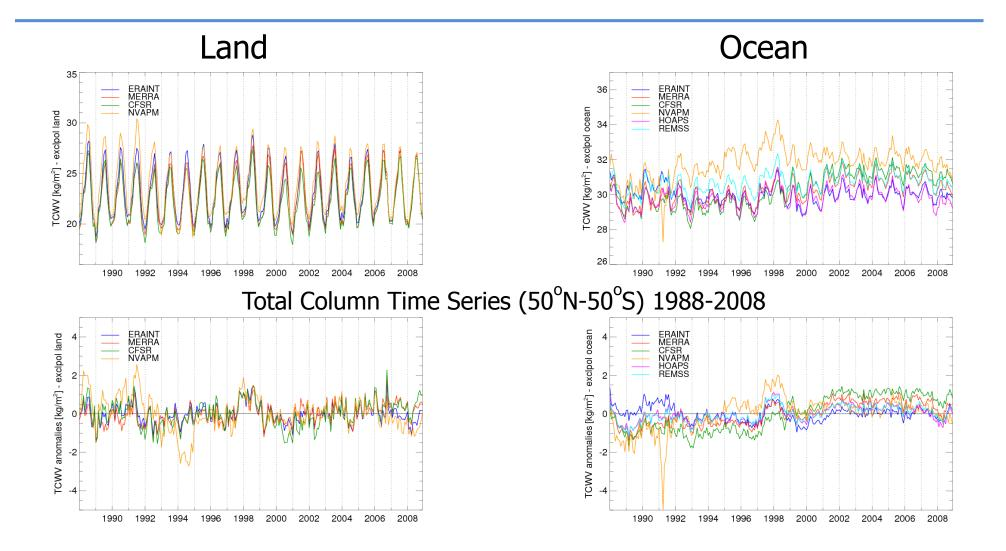


Figure B1 | The global annual mean energy budget of Earth for the approximate period 2000-2010. All fluxes are in Wm⁻². Solar fluxes are in yellow and infrared fluxes in pink. The four flux quantities in purple-shaded boxes represent the principal components of the atmospheric energy balance.



GEWEX Assessment of Water Vapour Data Records



Courtesy of M. Lockhoff and M. Schröder, 2014



Closing the Earth's Energy Balance

- To achieve a balance we are forced to make 'large' adjustments to our best estimate fluxes (10-15 Wm⁻²);
- At the TOA this is done w.r.t. the observed ocean heat uptake (e.g. Loeb et al., 2012);
- At the surface, two philosophical pathways have been followed:
 - 1) Small adjustment to turbulent fluxes Big decrease to radiation what is the missing sink of radiant energy?
 - 2) Big increase to turbulent fluxes Small adjustment to radiation where is the missing source of water?
- Recent studies (Rodell et al. (2015), L'Ecuyer et al. (2015)) try to objectively balance E&W cycles using Optimal Estimation Framework.

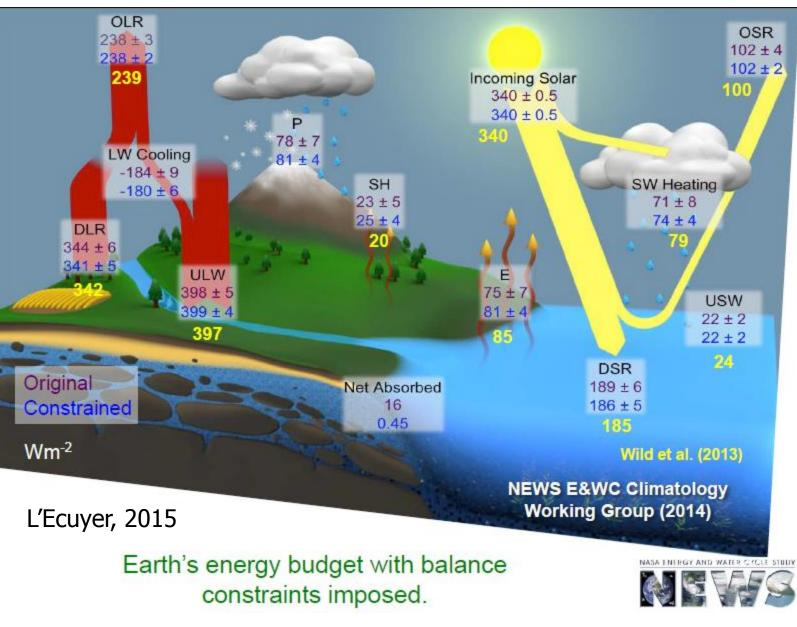


Energy Cycle

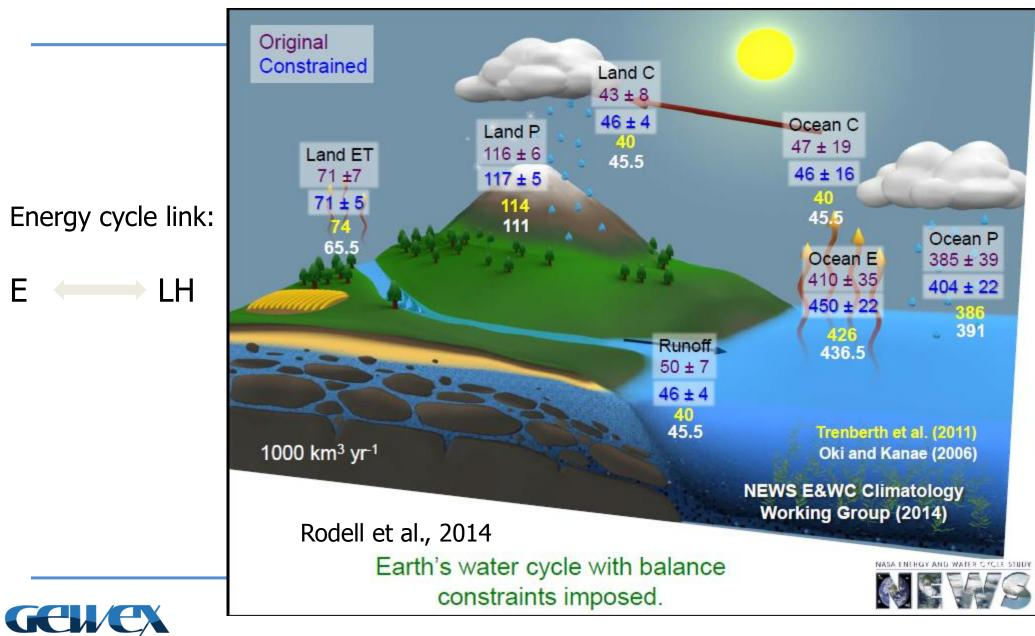
Satellite inputs include:

- Microwave radiance data,
- Lidar, radar data
- Vis/IR imaging radiance data
- GRACE gravity and Altimetry
- Assessment of uncertainties

Genex



Water Cycle



Constrained Estimates Realistic?

Flux	Raw	Optimized	Change	Error	
OLR	238	239	1	2	
OSR	100	102	2	5	
DLR	344	341	3	7	BSRN
DSR	190	186	4	6	
E	75	81	6	7	
Р	77	81	4	7	
SH	21	25	4	5	
L'Ecuyer,	2015	All in Wm ⁻²			



Uncertainties

- Risk management and decision making
- Propagation along the value chain
- Need for traceability and reference observations
- Capturing uncertainties
- Error co-variances

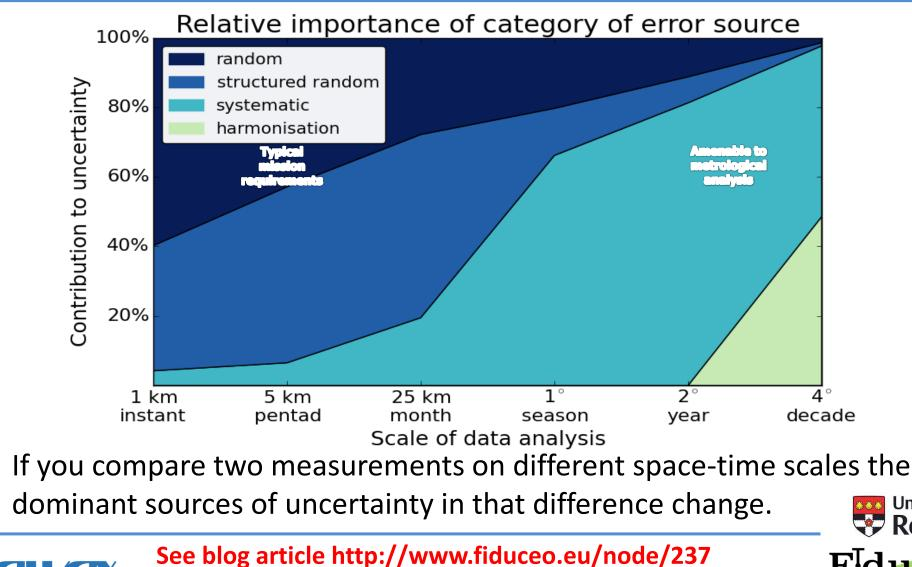


- Capturing new skill (reanalyses, sub-seasonal to decadal forecasts)
- How good is good enough? Model development and assessment

Courtesy of M. Rixen, WCRP Joint Planning Staff



Why consider **all** types of uncertainty?



Fduceo

Courtesy of Chris Merchant, U. Reading

Message Points

- Radiation at the Earth's surface is a fundamental component of the surface energy budget;
- Crucial to understand how the climate system works, including its energy and hydrological cycles;
- Systematic BSRN measurements are needed for monitoring climate variability and change, and for evaluating products based on satellite data (radiation fluxes, surface albedo, AOD) and from reanalyses and climate model runs;
- Spatial and temporal coverage extension remains an issue;
- Continuous calibration of BSRN *instruments across the sites* and knowledge of uncertainty for the measurements is essential.



Thank you!

Please continue this important work!

- I wish a successful workshop that helps to further sustain the BSRN.
- Do not hesitate to approach the panel chairs with issues.

